# IH 635 EAST PHASE 3

From US 75 to IH 30

# Regional Transportation Council April 12, 2018

Michael Morris, P.E.

Director of Transportation

Ken Kirkpatrick
Counsel for Transportation

Christie Gotti
Senior Program Manager
Transportation Project Programming





# **IH 35W**



# IH 635 EAST PHASE 3: WORK UNDERWAY

Noise Walls

Major Utility Relocation

Right-of-Way Purchase

Skillman/Audelia Funds Already Approved by Commission

# THREE CONCURRENT ELEMENTS ON IH 635 EAST FROM MARCH RTC MEETING

Continue RTC Member Engagement with State Officials

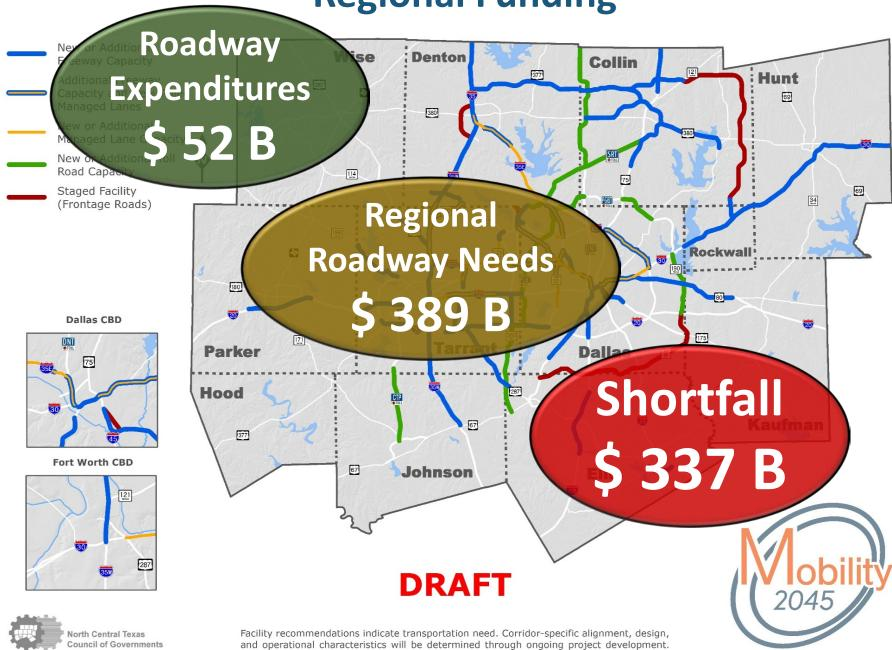
Answers to Questions/Risk Assessment Response to Legal Question from Last Month

Options to Close Funding Gap

# MAPPING RESPONSIBILITIES IN TRANSPORTATION PLANNING

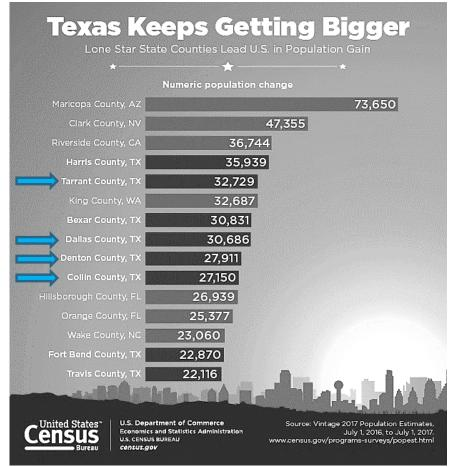
|                               | Regional<br>Transportation<br>Council              | Texas Transportation Commission         | Texas Representatives and Senators             |
|-------------------------------|--|---|--|
| Timeframe                     | Short Term<br>Long Term                            | Short Term<br>Long Term                 | Short Term                                     |
| Geography and Population Size | DFW Region   | State of Texas                          | District                                       |
| Scale                         | System   | System                                  | Project  |
| Focus                         | Multimodal<br>Address<br>Congestion<br>Air Quality | Rural/Urban Balance System Preservation | District Needs Revenue Oversight/ Transparency |

# **Regional Funding**

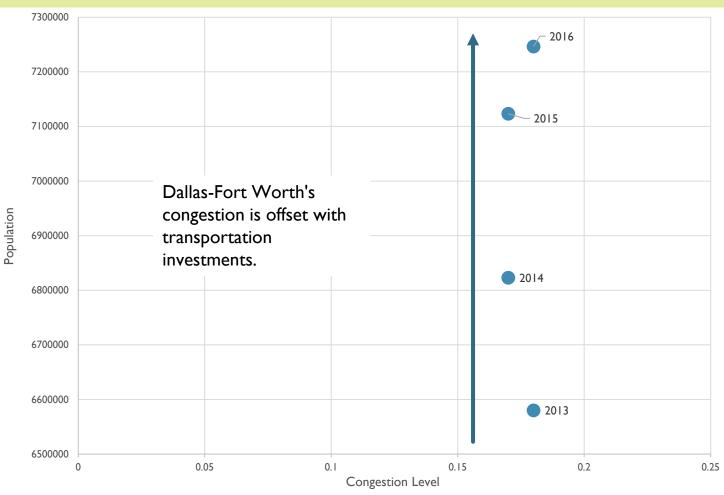


# CENSUS BUREAU ESTIMATES SHOW DFW METRO AREA HAS LARGEST GROWTH IN THE UNITED STATES

From July 1, 2016, to July 1, 2017, the Dallas-Fort Worth-Arlington metropolitan area's population increased by 146,000.

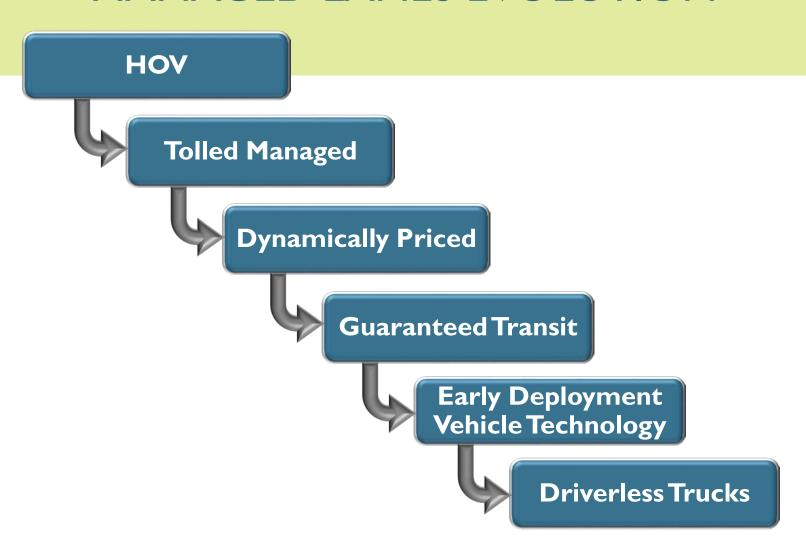


## DFW CONGESTION LEVELS

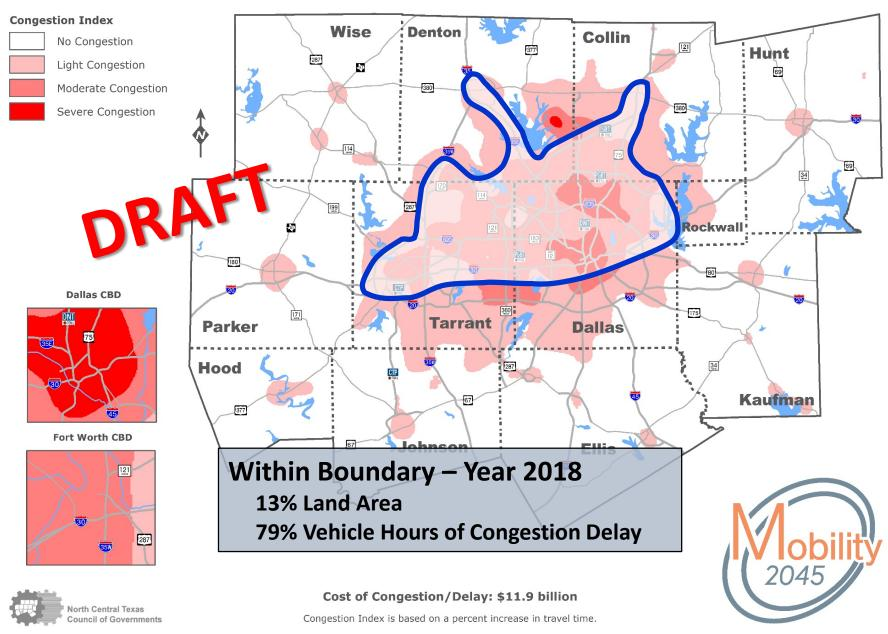


Sources: TomTom Traffic Index 2013, 2014, 2015, and 2016 Data; North Central Texas Council of Governments

### MANAGED LANES EVOLUTION



## **Toll Managed Lane System Policy Boundary**



# INVENTORY OF OPTIONS

| Family   | Option   | Express Lane Alternative  Description                              |  |
|----------|----------|--|--|
| Family I | I        | No Build   |  |
| Family 2 | 2        | Express Lane All the Way   |  |
| Family 3 | 3,4,5    | No Express Lane  |  |
| Family 4 | 6,7,8    | Tolled Managed Lane to Royal<br>Miller/Nothing East                |  |
| Family 5 | 9        | Tolled Managed Lanes to Royal<br>Miller/Non-Tolled Rest of the Way |  |
| Family 6 | 10,11,12 | Tolled Managed Lanes the Whole Way                                 |  |

#### IH 635 EAST POTENTIAL AREAS OF RISK

Existing Tolled Managed Lane (CMAQ) (23 USC 116, 23 USC 149)

State Implementation Plan (40 CFR 93.113(a))

No Toll Conversion Restriction (Texas Transportation Code 228.201)

Environmental Clearance (43 TAC 2.85)

RTC Policy Consistency (RTC P17-01)

Air Quality Conformity (40 CFR 90.109)

Congestion Management Process (23 CFR 450.322)

Consistency with Draft Mobility 2045 (23 CFR 450.326(i))







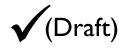


Reevaluation

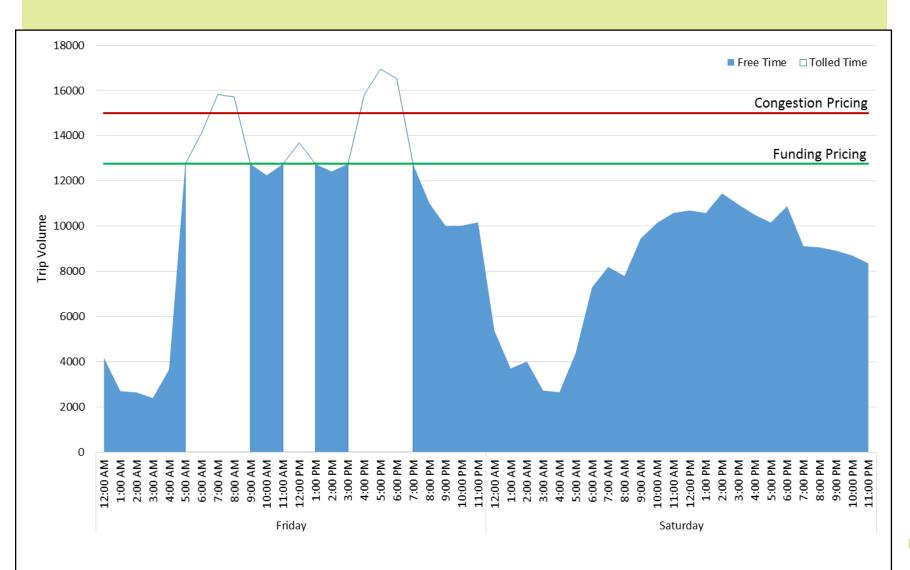








### FRIDAY-SATURDAY HOURLY VOLUMES



#### **TOLLED MANAGED LANES**

Purpose: Manage Congestion

**Effect: Increase Mobility** 

Guaranteed Speeds with Tolled Managed Lanes

Speeds 50% Faster for Non-Tolled Lanes

Speeds 75% Faster for Tolled Lanes

Project Funding Supplement

Drivers Have Choice and Predictability

Managed Lanes have Free Periods

## **ACTION REQUESTED**

Approve RTC Resolution R18-01

Instruct Staff to Advance Family 6, Options 10, 11, and 12 and Other Funding Options that Maximize System Implementation

# IH 635 LBJ East

From US 75 to IH 30

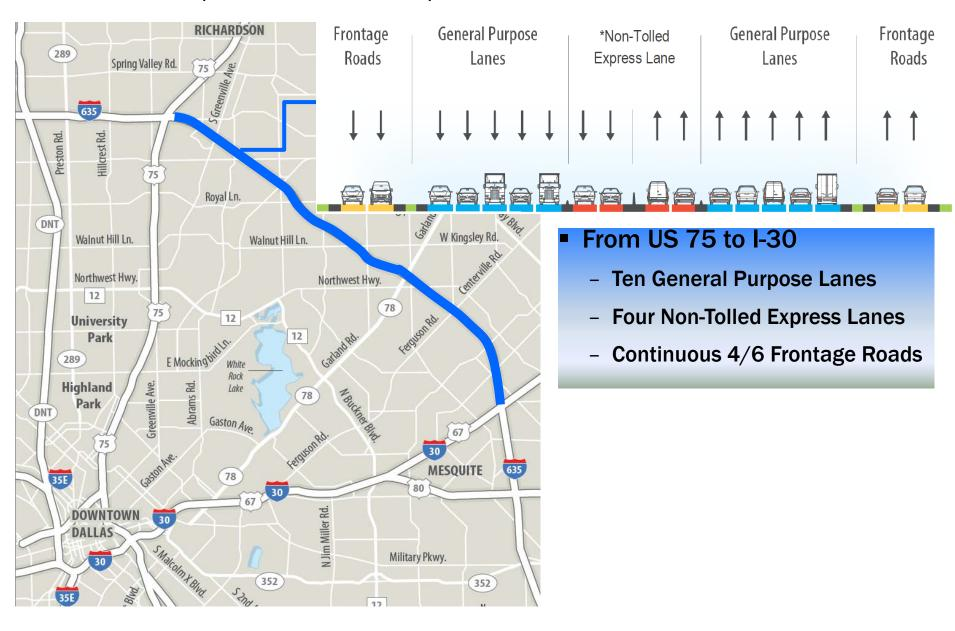
#### Option 1 - No Build



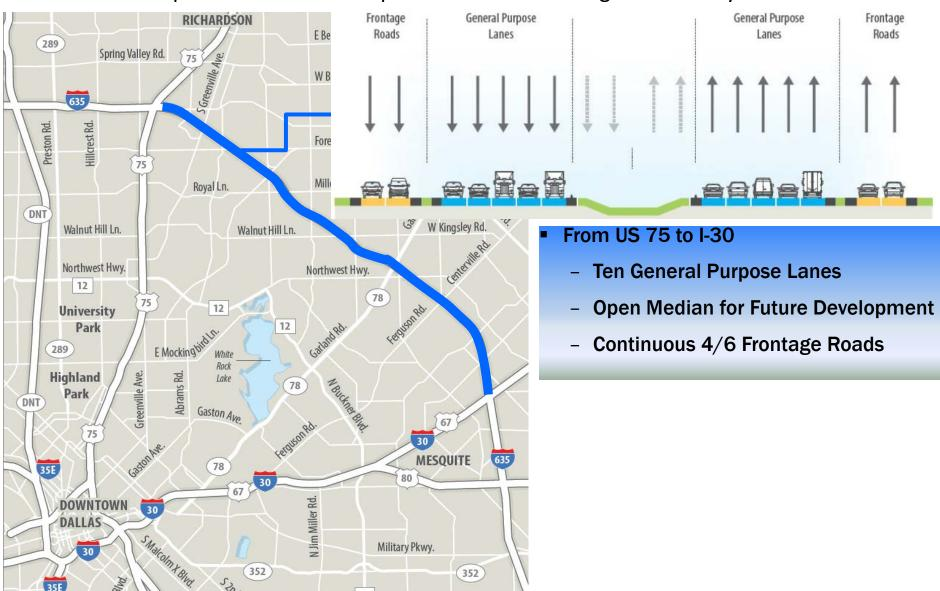
#### From US 75 to I-30

- Existing Condition
  - Eight General Purpose Lanes
  - Two HOV/Express (Tolled SOV) Lanes
  - Discontinuous 4/6 Frontage Roads

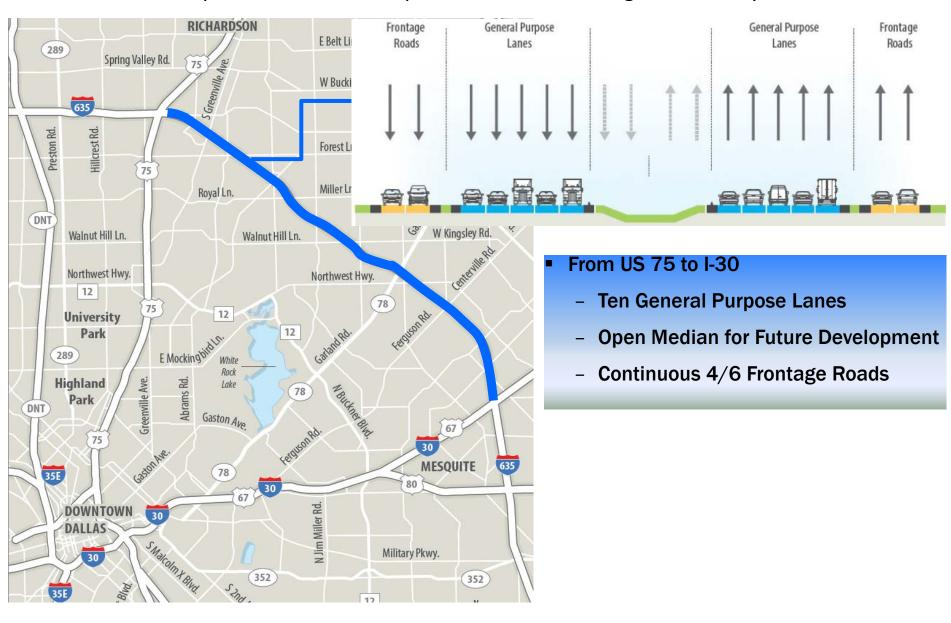
#### Option 2 – Non-Tolled Express Lanes From US 75 – I-30



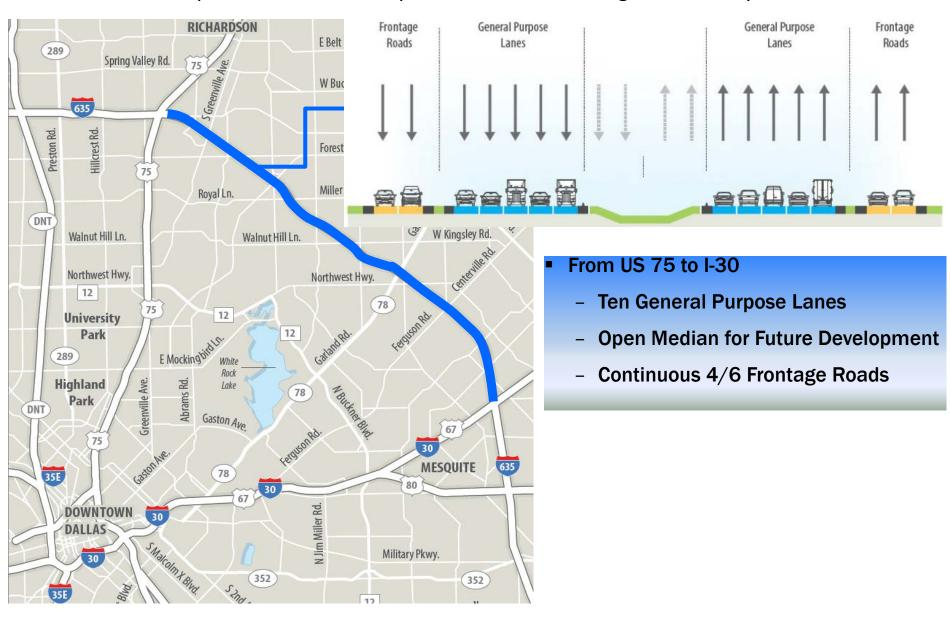
#### Option 3 – General Purpose Lanes and Frontage Roads Only



Option 4- General Purpose Lanes and Frontage Roads Only



#### Option 5– General Purpose Lanes and Frontage Roads Only



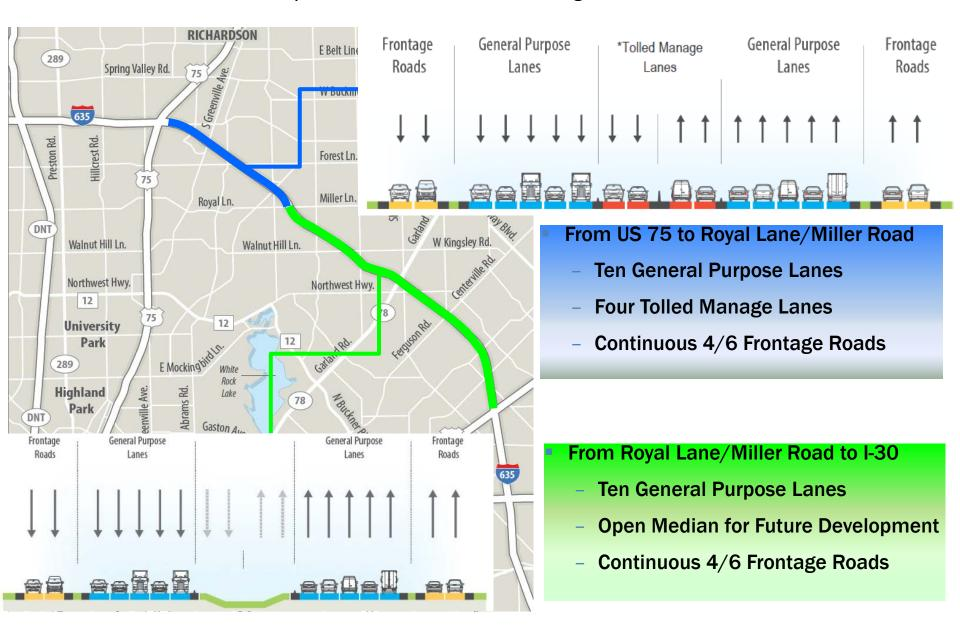
#### Option 6 – Partial Tolled Managed Lanes



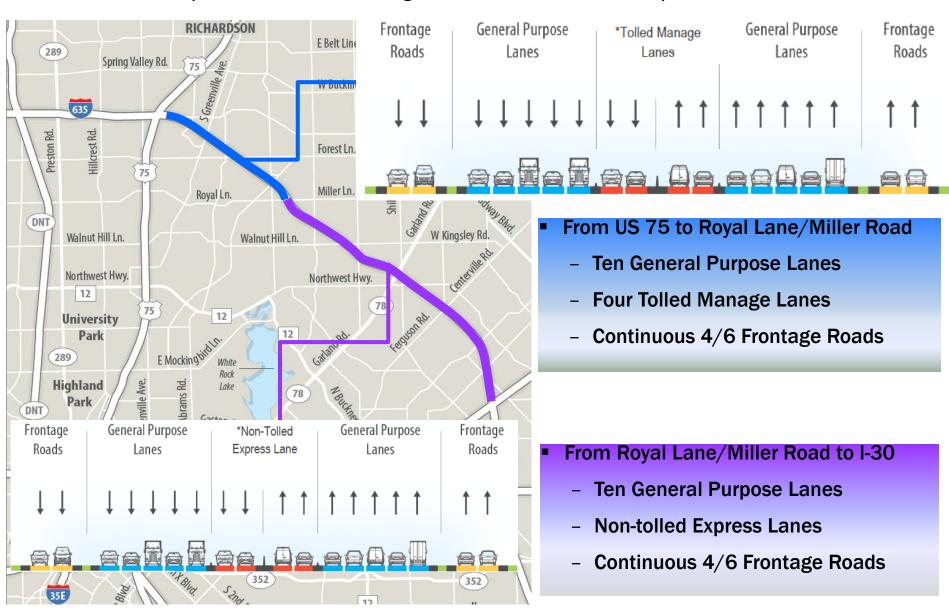
#### Option 7 – Partial Tolled Managed Lanes



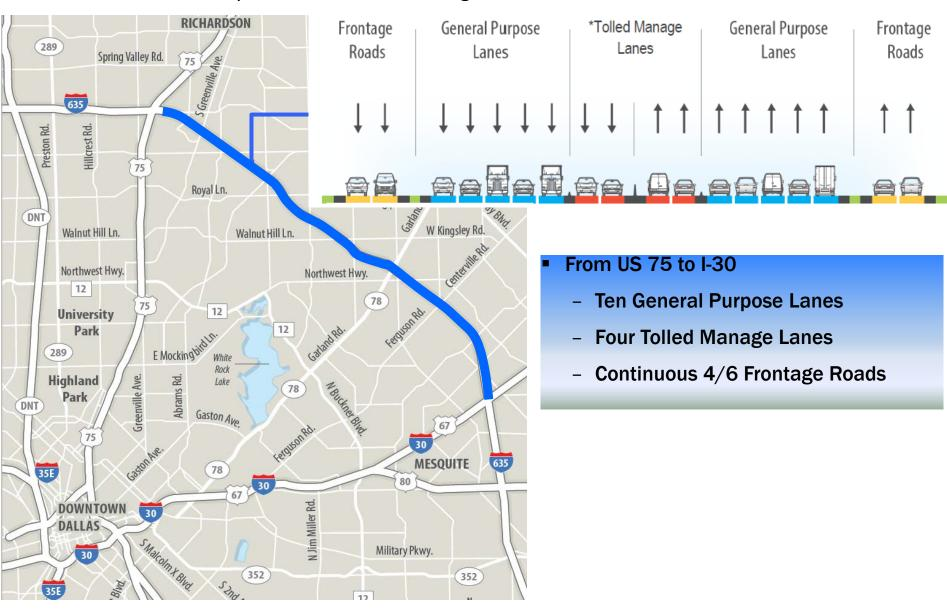
#### Option 8 – Partial Tolled Managed Lanes



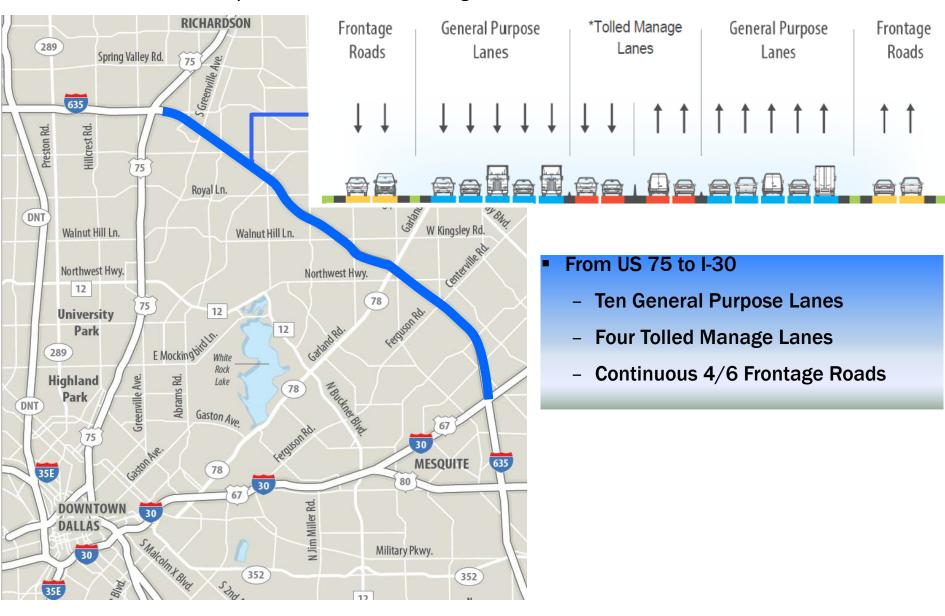
#### Option 9 – Tolled Managed Lanes & Non-Tolled Express Lanes



Option 10 – Tolled Manage Lanes from US 75 to I-30



Option 11 – Tolled Manage Lanes from US 75 to I-30



Option 12 – Tolled Manage Lanes from US 75 to I-30

