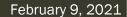
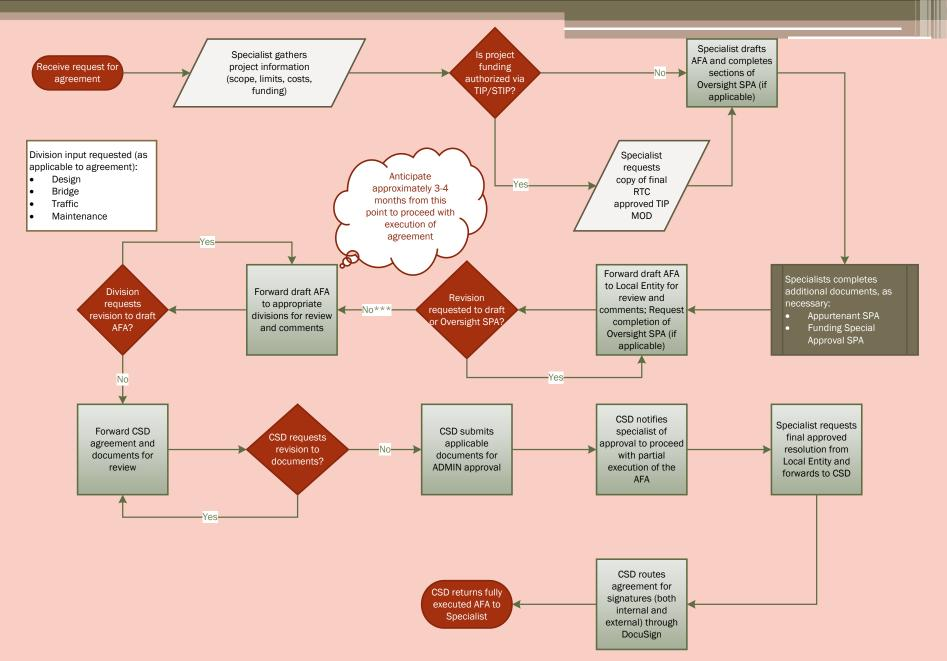
### **Dallas District AFA Execution Process**





Below is a list of additional information required of the local entity to facilitate drafting of the agreement:

- Project Location Map (see Example Map 1)
  - o Please Do Not use aerial or satellite imagery
  - o Please ensure street names are visible on map
  - Identify where project begins and ends
  - o Embed the CSJ and project name within the final map image
  - Identify location of signal installations with a star on the map (see Example Map 2)
- Identify signature authority for the agreement and additional staff to receive signature notifications

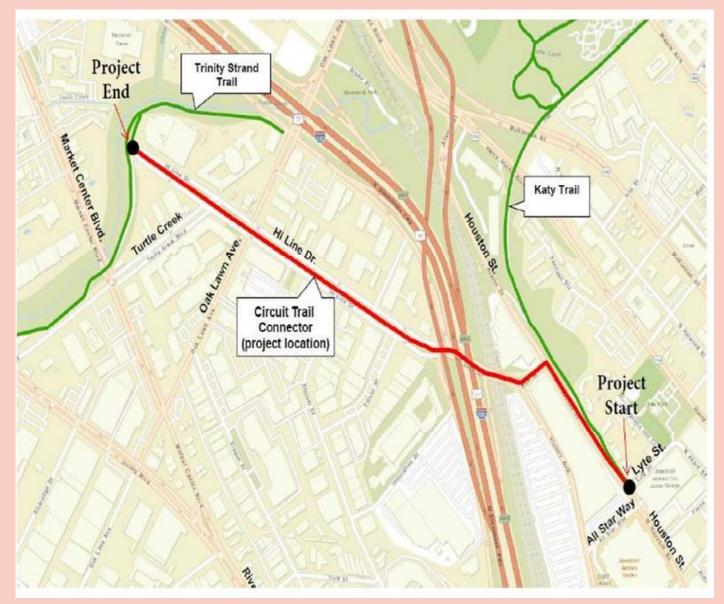
#### Example Project Location Map 1



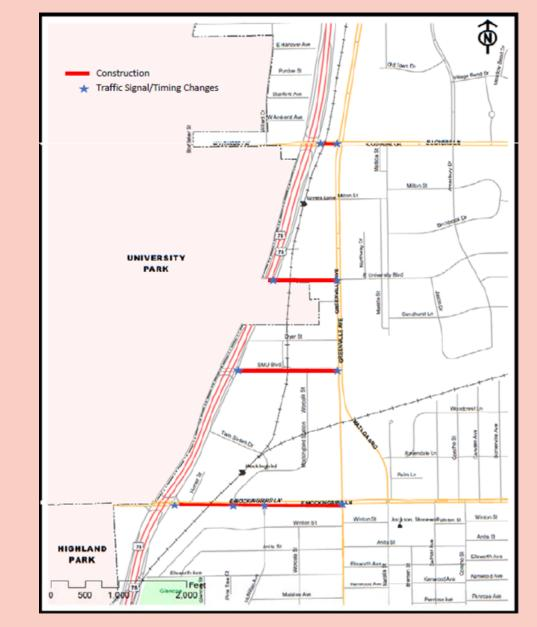
February 9, 2021

February 9, 2021

#### Example Project Location Map 1



February 9, 2021



#### Example Project Location Map 2 (including signal installations)