## **Rail Station Fact Sheet – Downtown Denton Transit Center**

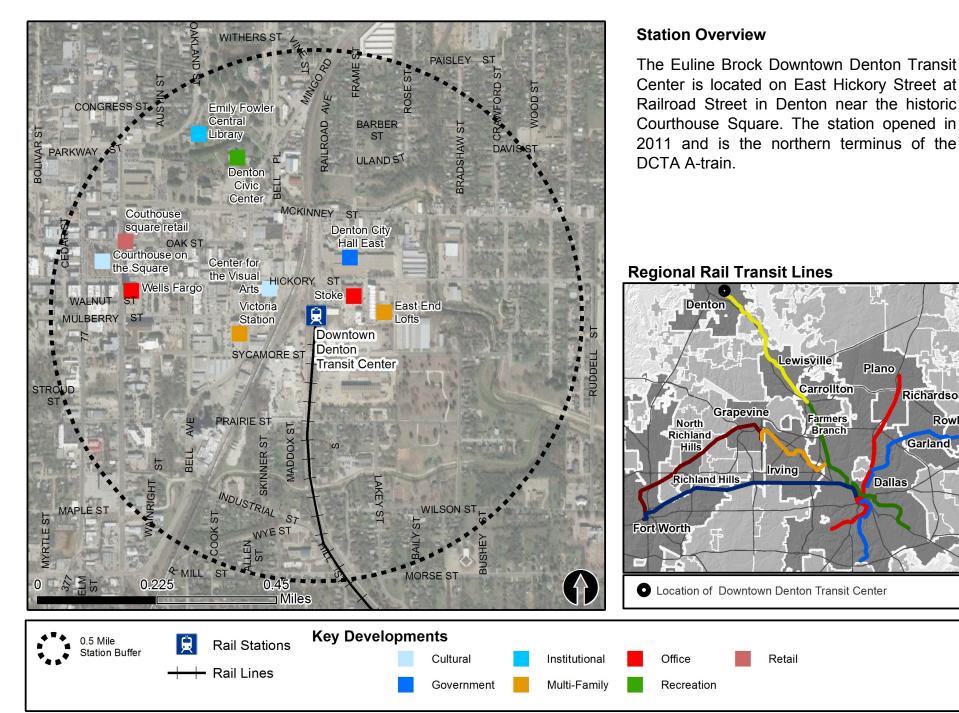


Richardson

Garland

Dallas

Rowlett



## **Rail Station Fact Sheet – Downtown Denton Transit Center**



#### Station Characteristics<sup>1</sup>

Address	604 E. Hickory Street
City	Denton
Agency	Denton County Transportation Authority
Rail Line(s)	A-train
Corridor	DCTA A-train
Year Opened	2011
Park & Ride Spaces	63

#### Ridership<sup>1</sup>

2015 Avg. Weekday	539
2015 Avg. Saturday	205
2015 Avg. Sunday	N/A

#### 2014 On-Board Transit Survey: Access Mode to Station<sup>2</sup>

Bike	3.6%
Drive Alone	9.4%
Carpool	0.0%
Walk	11.8%
Drop Off	10.2%
Other	0.0%
Transit Transfer	65.0%

#### **Station Area Plans and Studies**

Title	Downtown Denton Implementation Plan
Publisher	City of Denton
Year	2010 http://www.cityofdenton.com/departments-services/ departments-g-p/planning/downtown-implementation-
Web Location	plan-dtip-

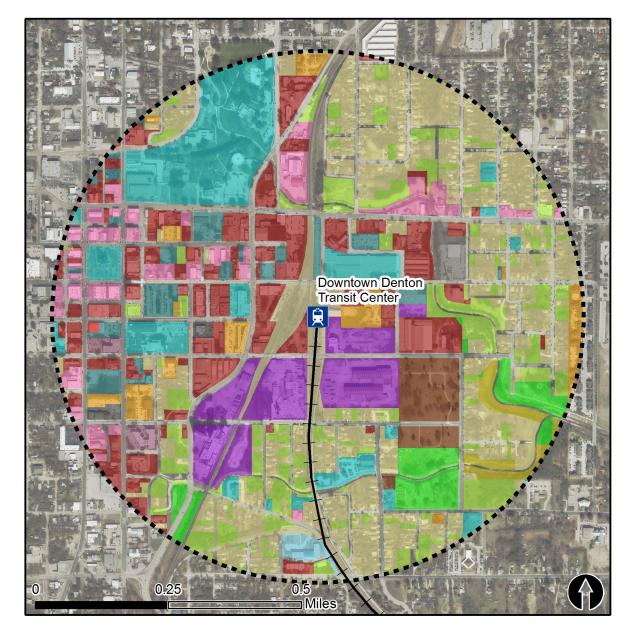
Station Area Characteristics (1/2 mile radius)		
Demographics <sup>3</sup>		
Total Population	9,036	
Population Density (pop/sq. mile)	3,571	
Average Median Age	30	
Average Median Income	\$32,385.43	
Housing <sup>3</sup>		
Total Housing Units	2,494	
Housing Density (units/sq. mile)	986	
Percent Occupied	90%	
Percent Owner-Occupied	44%	
Percent Renter-Occupied	56%	
Commute To Work <sup>3</sup>		
Percent Automobile	85.0%	
Percent Drive Alone	67.7%	
Percent Carpool	17.3%	
Percent Transit	0.2%	
Percent Bike	1.2%	
Percent Walk	7.6%	
Percent Other	1.5%	
Percent Work from Home	4.4%	
Percent Zero-Vehicle Households	10.1%	

# Traffic Survey Zone 2017 Employment Forecast2Total Jobs11,947Job Density (jobs/sq. mile)6,360

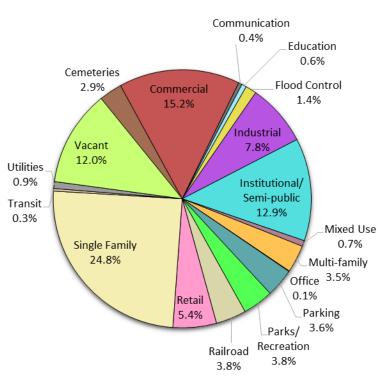
Sources: 1.Denton County Transportation Authority (DCTA), 2. NCTCOG, 3. U.S. Census American Community Survey 5 year estimates (2010-2014) by block group

## Land Use (2016) – Downtown Denton Transit Center

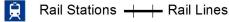






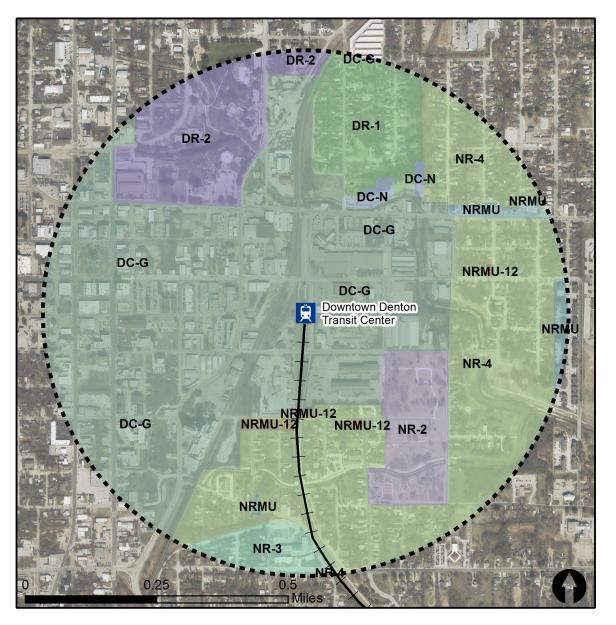






## Zoning (2016) – Downtown Denton Transit Center



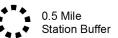


#### Zoning Districts

DC-G – Downtown Commercial General DC-N – Downtown Commercial Neighborhood DR-1, 2 – Downtown Residential NRMU-12 – Neighborhood Residential Mixed Use12 NRMU – Neighborhood Residential Mixed Use NR-2, 3, 4 – Neighborhood Residential

For more information on zoning, please visit the City of Denton Planning website at:

http://www.cityofdenton.com/departments-services/ departments-g-p/planning



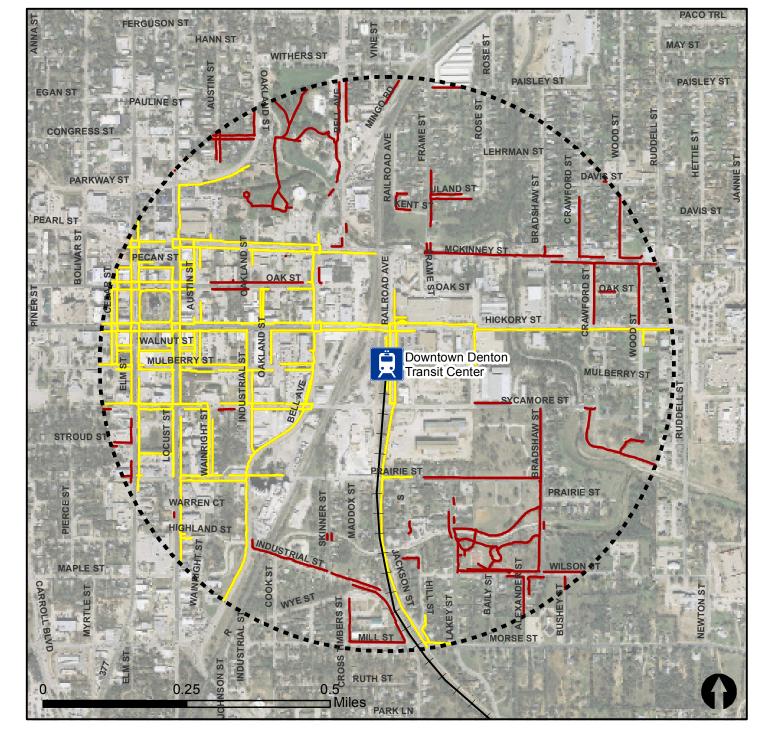
Ä

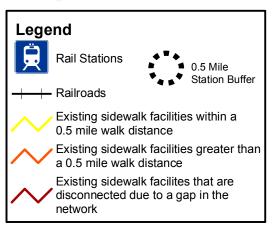
Rail Stations +++ Railroads

## **Pedestrian Routes to Rail - Downtown Denton Transit Center**





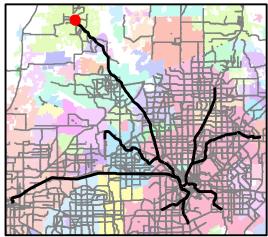




## **Project Overview**

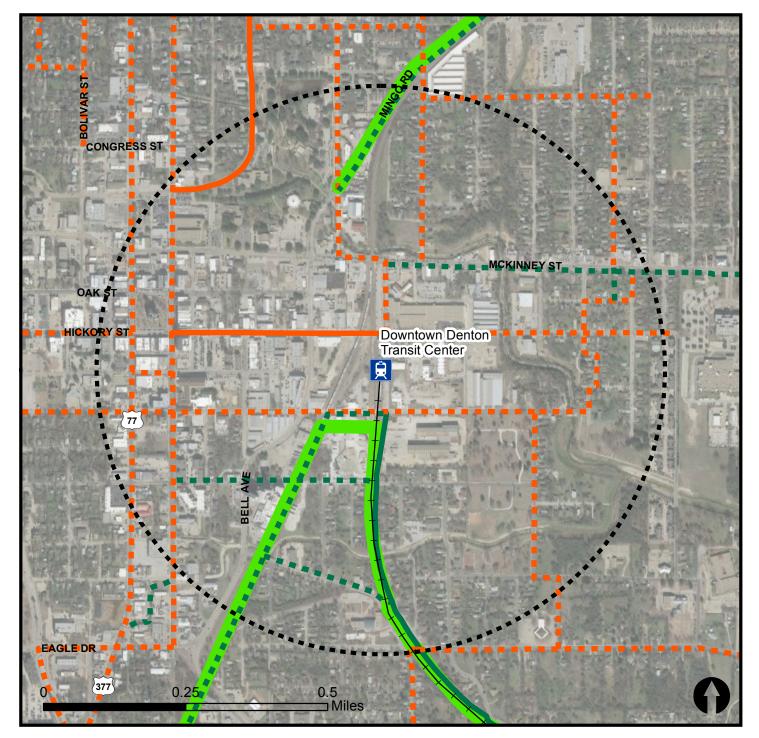
The Pedestrian Routes to Rail study identifies all existing pedestrian facilities within a half-mile radius of existing light rail and commuter rail stations in the Dallas-Fort Worth region based on 2014 data. ArcGIS Network Analyst tool was used to identify continuous facilities that are less than or greater than a half-mile actual walking distance to a station. The maps also reflect existing facilities that are disconnected due to gaps or other barriers not allowing a continuous pedestrian route to a station. The maps do not reflect the condition or ADA compliance of the existing infrastructure. More information on the Routes to Rail study and methodology is available at:

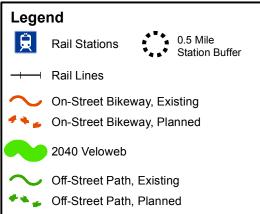
nctcog.org/RoutesToRail



## Bicycle Routes to Rail - Downtown Denton Transit Center







## **Project Overview**

The Bicycle Routes to Rail study identifies all existing and planned bikeways in proximity to existing or under-construction light rail and commuter rail stations in the Dallas / Fort Worth region based on 2016 data. The maps reflect off-street paths (trails) and streets designated by local adopted master plans for dedicated bikeways (e.g. bike lanes, cycle tracks) located on the street. In accordance with the Texas Transportation Code, bicyclists have a right to the road. As such, the map does not reflect other roadways around the station that may have signed bike routes or by state law may be used by bicyclists. More information about the Routes to Rail study and methodology is available at: nctcog.org/RoutesToRail

