# Drone Use in Public Works Departments

Tailored for: NCTCOG Public Works Seminar

Presented by: Trent Lewis, FPC, PondMedics

#### **TODAY'S TOPIC**

What data are we collecting and using from our sUAS data collection?



# Hydrographic Survey General Applications

- Aquatic vegetation mapping/control
- Safety, rescue and emergency use
- Fisheries management
- Boating and fishing
- Fisheries/wildlife habitat development



# Hydrographic Survey Applications for Engineers

- Planning, permitting and modeling
- Dredging planning, EOC and verification
- River-crossing utilities
- Renovation planning and execution
- Sedimentation monitoring (over time)
- Land use planning
- Construction and excavation
- Water volume calculations (strapping tables)

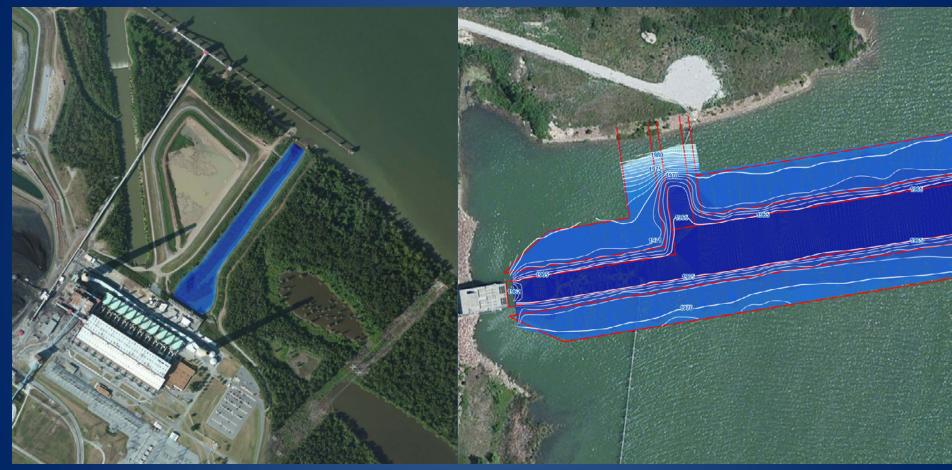


# **Hydrographic Survey Clients**

- <u>Urban storm water systems</u> cities, developers, existing communities, dam safety
- <u>Drinking water suppliers</u> intakes, lagoons, sediment basins
- Safety and rescue operations fire/police
- Environmental consulting wetlands, lakes, wildlife
- Reserve studies projecting dredging needs
- Dredging verification
- <u>In-house</u> modeling, planning, permitting



# **Potable Water Intakes**






### **Power Plant Lakes**



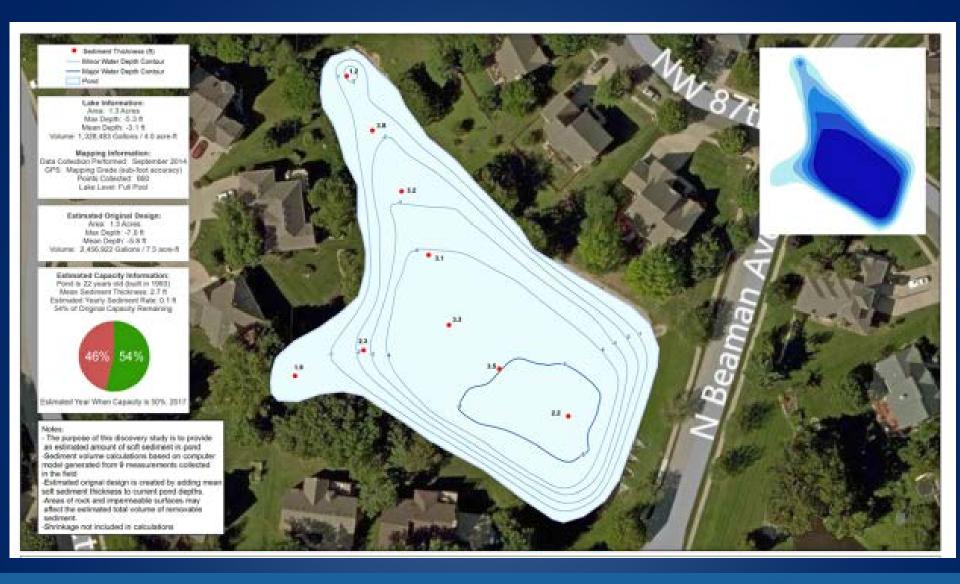


# Potable Water / Utilities








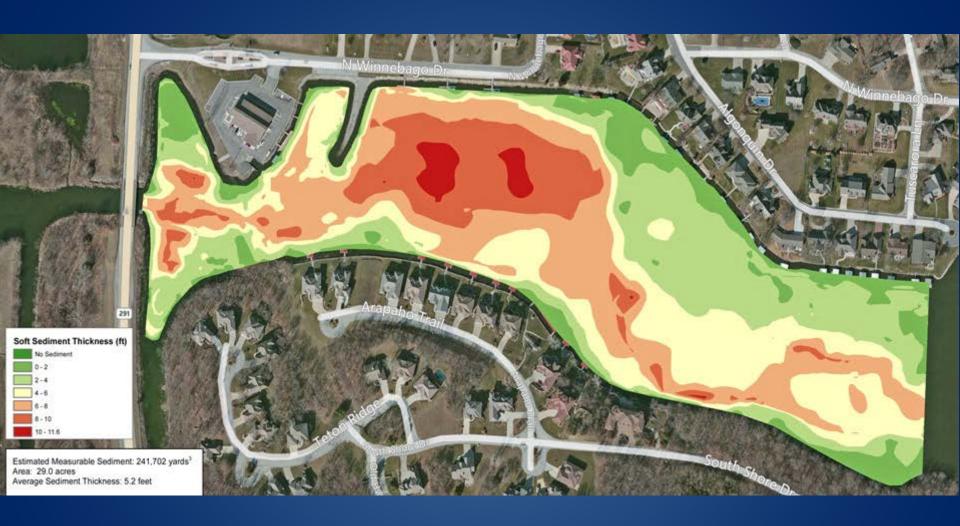


Pond Medics
Incorporated

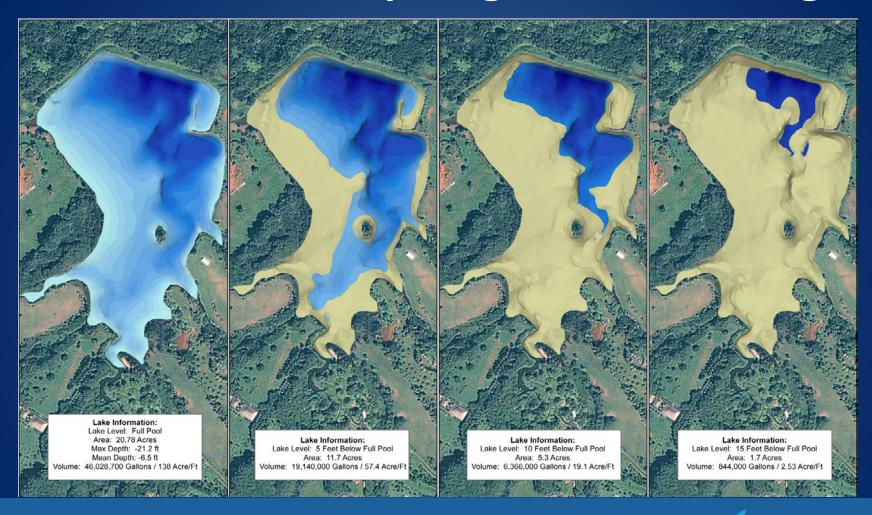






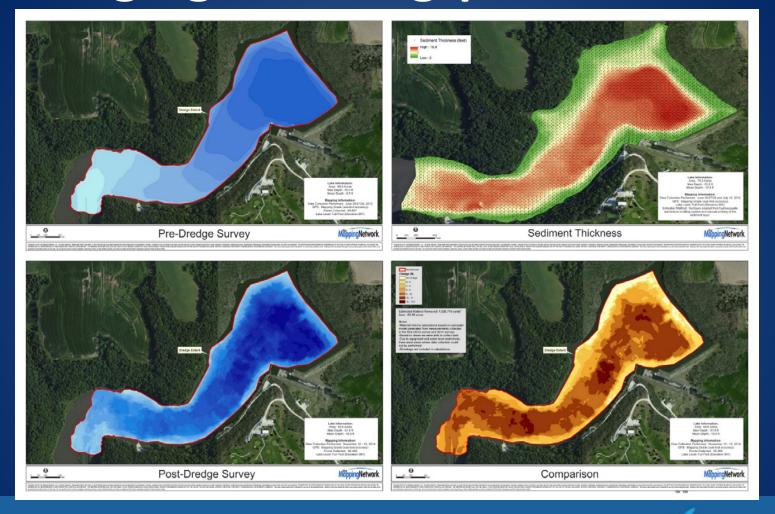


# Water Utilities | Irrigation Planning



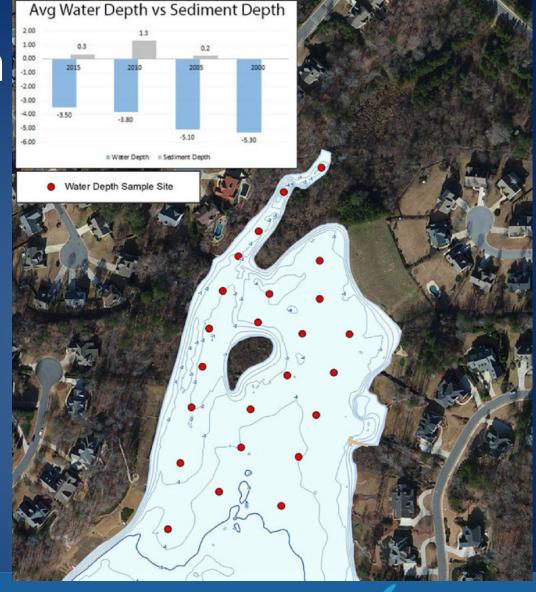


# **Dredging Planning | Verification**





# Sedimentation Tracking

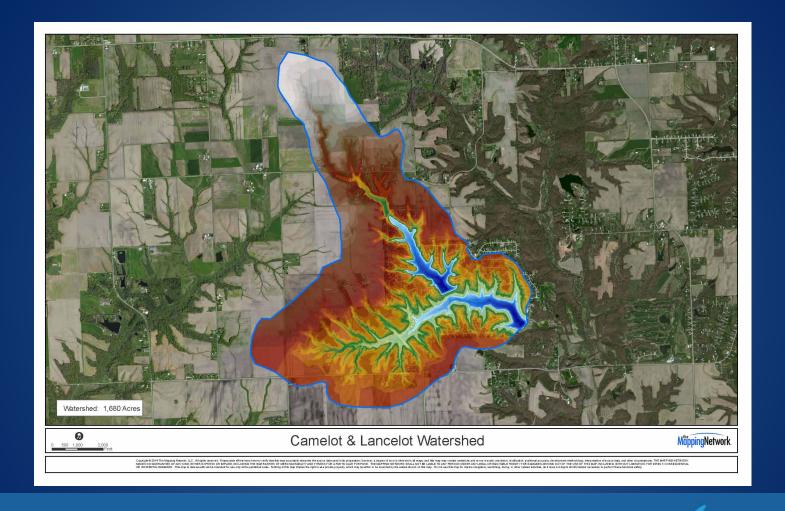




# **River and Stream Systems**



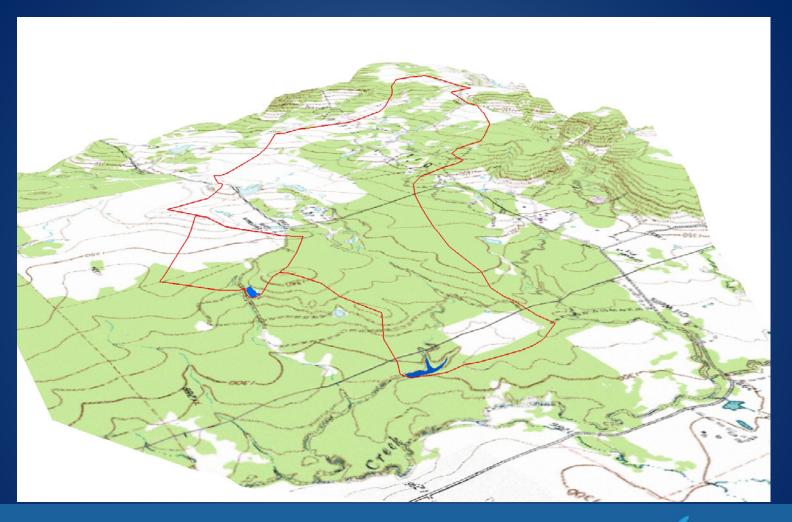




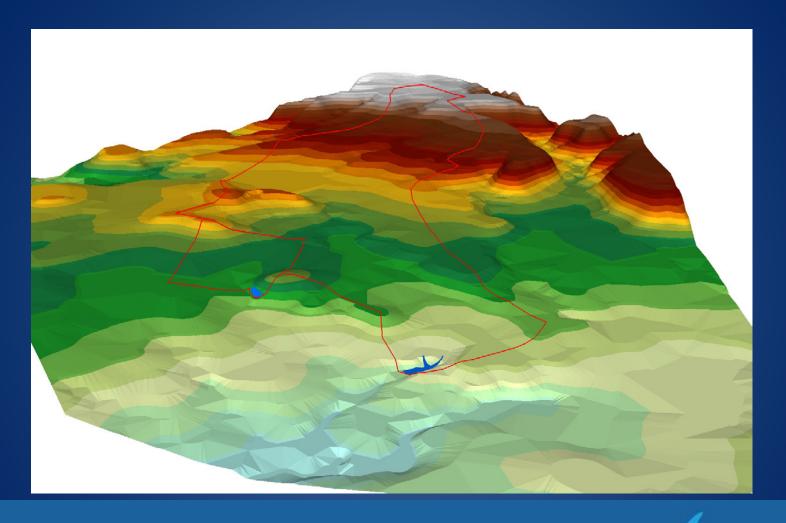



























# Origins












**Hydrographic Surveys/Data Collection for Engineers** 

# Origins











# PondMedics, Inc.





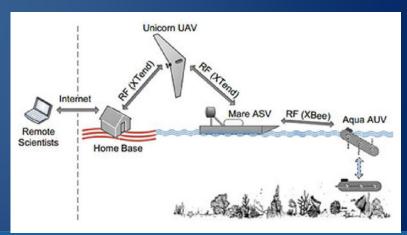




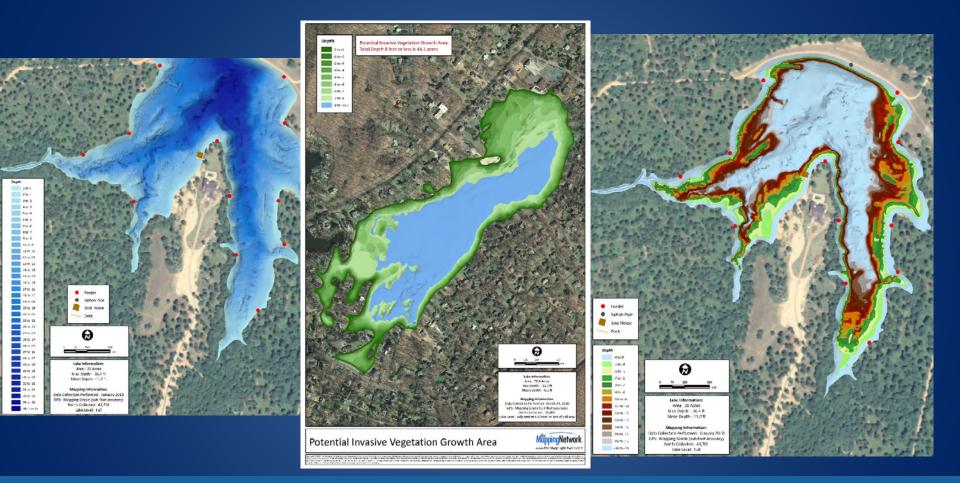









#### Waterborne Robots to Collect Data



















# **Application**








### Geo-referenced Orthomosaics






#### DEM



**Hydrographic Surveys/Data Collection for Engineers** 

POND + MEDICS
INCORPORATED

#### **DSM**





#### Static 3D/Point Cloud



GEO-REFERENCED 3D MODEL AND POINT CLOUD GENERATION



## Mapping Resolution













#### **Creating Flight Plan**




Presented by: Trent Lewis, FPC – Senior Consultant and Certified Fisheries Professional

POND + MEDICS
INCORPORATED
















ORTHORECTIFED IMAGE
6 CM PIXEL RESOLUTION FROM 200M FLIGHT ALT

**Hydrographic Surveys/Data Collection for Engineers** 

POND + MEDICS
INCORPORATED



VOLUME AND ELEVATION MEASUREMENTS
ON COMBINED DEM AND ORTHO
6 CM PIXEL RESOLUTION FROM 200M FLIGHT ALT

**Hydrographic Surveys/Data Collection for Engineers** 

POND + MEDICS

### Opportunities

- A. GIS in-field use
- B. Efficiency
- C. Monitoring
- D. Real-time data
- E. Regulatory
- F. Economies of Scale















# Q&A

Trent Lewis, FPC
Urban Pond and Lake Specialist
PondMedics, Inc.
972.334.0104 ext 401
trent@pondmedics.com

**Drone Data Uses for Public Works Departments** 

