

ACCESS NORTH TEXAS

County Public Outreach Meeting – Collin County

March 6, 2025



- Intro to Staff and NCTCOG
- Access North Texas
- The 2022 Plan
- Goals & Strategies
- County-Specific Public Transportation
- Timeline
- Public Survey
- Activities

NCTCOG

- Established in 1966 as a voluntary association assisting local governments in the North Central Texas region.
- PLANNING for common needs
- COOPERATING for mutual benefit
- COORDINATING for sound regional development
- The Transportation Department, federally designated as the Metropolitan Planning Organization (MPO), coordinates service and creates short-term and long-term plans.

Wise Denton Collin Hunt Rockwall Parker **Dallas** Tarrant Palo Pinto Kaufman . . Hood Johnson Ellis Erath Navarro


www.nctcog.org

WHAT IS PUBLIC TRANSPORTATION AND NCTCOG'S ROLE?

Public transportation is considered a general or specialized transportation service provided to the public on a regular basis.



Example modes: Fixed route bus, On-demand microtransit, Demand-Response Paratransit (for eligible riders), Light rail, Commuter train (ex.TRE), Streetcar



- Who operates public transportation in our region?
 - Transit Authorities (3 large; DART, DCTA, Trinity Metro)
 - Small Transportation Providers (Urbanized and Rural)
 - Private companies (contracted with cities)



ACCESS NORTH TEXAS

- Regional Public Transportation Coordination Plan to:
 - ✓ Identify the public transportation needs of older adults, people with disabilities, individuals with lower income, and others experiencing transportation challenges.
- Specify strategies to:
 - √ Address needs and current challenges
 - √ Eliminate gaps in service
 - ✓ Avoid duplication of transit services



Source: Getty Images

Updated every 4 years




ACCESS NORTH TEXAS

- Meets Federal and State requirements for transit coordination within our region
- Information can be used for planning & funding decisions
- Visit www.accessnorthtexas.org to find previous versions of the plan








THE 2022 PLAN

- The most recent update was adopted by the Regional Transportation Council (RTC) in 2022
- The Plan Includes:
 - √ Executive Summary
 - ✓ Regional Goals
 - √ County-Specific Chapters
 - ✓ County-Specific Prioritized Strategies
 - ✓ Get-A-Ride Guide
- Public feedback is used to help develop the regional goals and prioritized strategies
- Surveys are available to collect public feedback



REGIONAL GOALS FROM THE 2022 UPDATE



(I) Plan and develop transportation options by assessing community needs and challenges



(4) **Support** public transportation recovery and growth



(2) Implement services by enhancing transportation options and expanding where service gaps exist



(5) Promote access and information about available transit



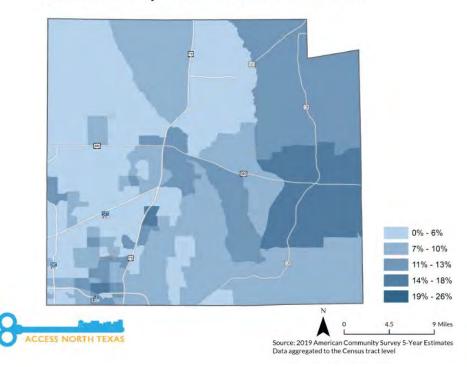
(3) Coordinate with transportation providers, public agencies, and stakeholders to increase efficiencies

COLLIN COUNTY PRIORITIZED STRATEGIES FROM THE 2022 UPDATE

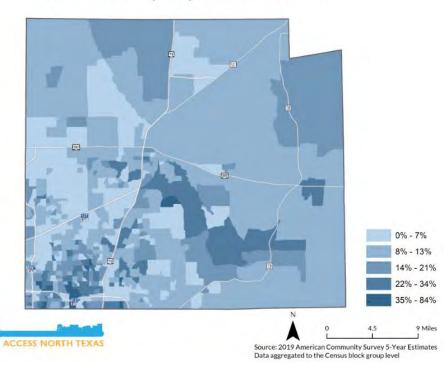
REGIONAL GOAL	COLLIN COUNTY-SPECIFIC STRATEGIES
Plan and Develop Transportation Options by Assessing Community Need and Challenges	A) Develop potential connections from commuter bus lines to light rail service B) Invest in programs to assist with filling gaps in public transportation and facilitate service for work-related trips
Implement Services by Enhancing Transportation Options and Expanding Where Service Gaps Exist	A) Improve existing public transportation options to better fit the needs of riders and households with 1 or zero cars by increasing service frequency and availability B) Expand eligible trips for specialized public transportation services to include employment, social, religious, and well-being trips C) Expand public transportation services to key destinations throughout the region without comprehensive service and support regional integration of new services.
Coordinate with Transportation Providers, Public Agencies, and Stakeholders to Increase Efficiencies	A) Improve coordination among public transit providers and cities that lack public transportation B) Work with regional and local organizations to increase ease of travel across municipal and county boundaries C) Identify, evaluate, and implement where appropriate, non-traditional ways to deliver and support public transportation, including but not Ilmited to partnerships among public transit agencies, private transportation providers, transportation network companies, shared use mobility programs, and volunteer drivers
Support Public Transportation Recovery and Growth	A) Promote safe and healthy practices on public transportation services B) Explore sources of local revenue for public transportation through partnerships, sponsorships, and contracting for service C) Advocate to integrate funding sources to maximize efficiency and increase availability of affordable public transportation options.
Promote Access and Information about Available Transportation Options	A) Identify, recruit, educate, and support influential champions for public transportation (elected officials, community leaders, or business leaders) to promote and support public transportation through leadership, policy, or funding initiatives

COLLIN COUNTY DEMOGRAPHICS

Collin County Persons with Disabilities

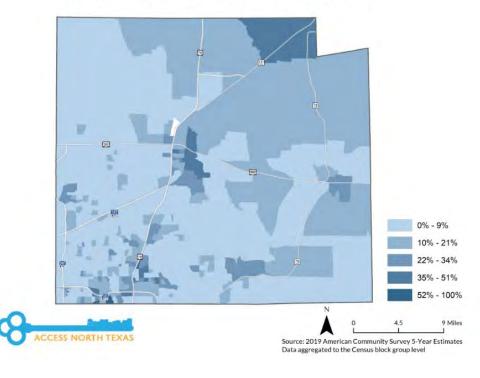


Collin County Population Over 65

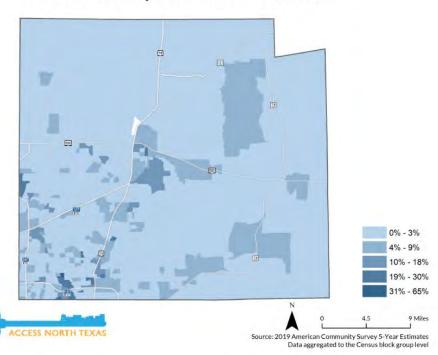


COLLIN COUNTY DEMOGRAPHICS

Collin County Low-Income Individuals



Collin County Zero-Car Households





Collin County Transit Providers

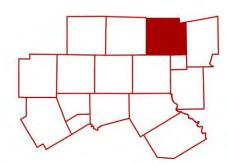
Dallas Area Rapid Transit

Collin County Transit

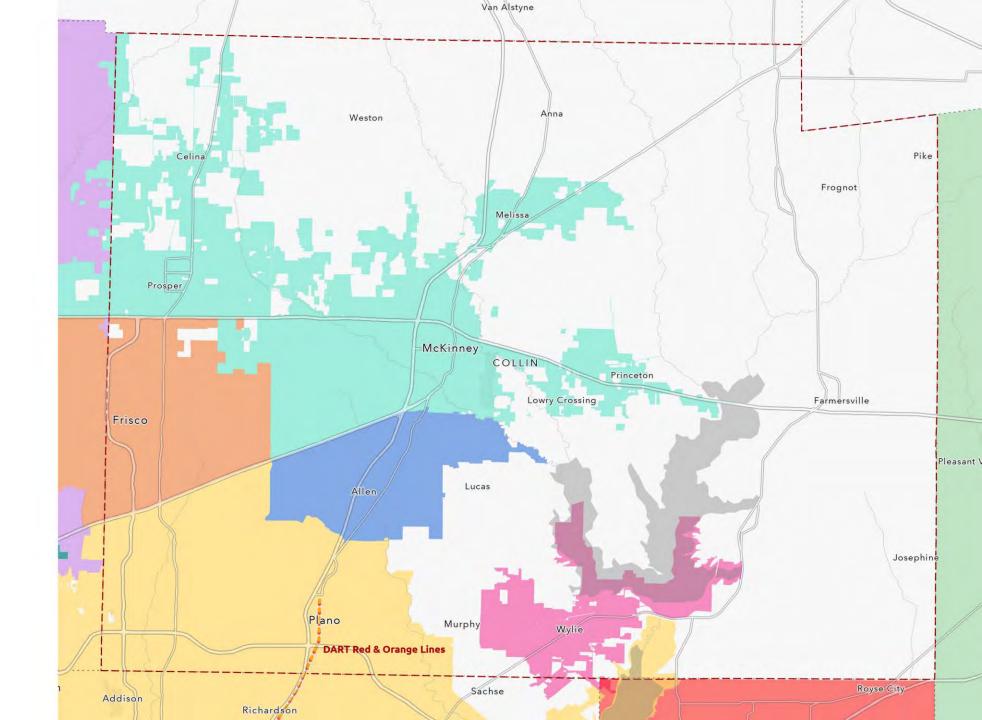
Frisco Demand Response


Collin County Rides

Ride Awake Wylie









TIMELINE FOR 2026 UPDATE

Phase I

Public outreach (Spring 2024 – Mid-Spring 2025)

Phase 2

Data analysis (Begins in Mid-Spring 2025)

Phase 3


Develop Goals, Strategies, Draft Chapters (Begins in Summer 2025)

Phase 4

Public Comment on the Plan (Begins in Spring 2026)

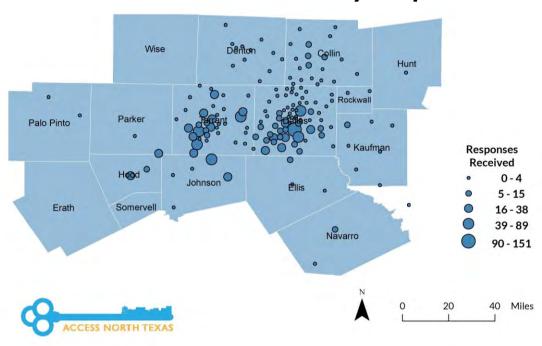
Phase 5

Release Update (In Fall 2026)



ACCESS NORTH TEXAS SURVEY


2022 Access North Texas Regional Distribution of Public Survey Responses



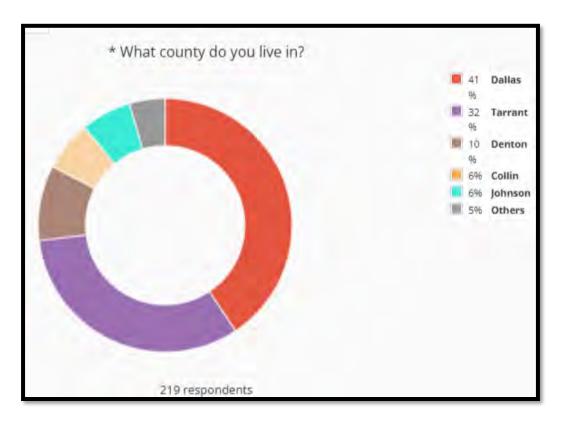
Public Survey

Agency Survey

Survey Translations




ACCESS NORTH TEXAS SURVEY – EXAMPLE FEEDBACK (2/5/2025)



ACCESS NORTH TEXAS SURVEY – EXAMPLE FEEDBACK (2/5/2025)

78% Drive myself	154~
Public transit bus or rail (Ex. train)	90~
33% Walking	70~
Carpool with friends and/or family	63~
Private transportation company (Ex. taxi, Uber, Lyft)	55~
14% Bicycling	29~
Other	12~
Paratransit	90
Community bus or van	8~
0% Vanpool	0~



ACCESS NORTH TEXAS SURVEY – EXAMPLE FEEDBACK (2/5/2025)



STAKEHOLDER MEETINGS

Starting in Spring 2025

Review transportation providers and solicit feedback

County-specific meetings, combination of in-person and virtual

Regional meeting in April 2025 (virtual)





Source: Getty Images (both photos)

STAKEHOLDER MEETING ACTIVITY INSTRUCTIONS

Activity One

How Can Transit Be The Answer Identify Challenges

- Use a sticky note and marker to provide feedback
- Apply sticky note to the activity paper

Activity Two


Ask About Access North Texas Feedback to Improve Access

- Use a sticky note and marker to provide feedback
- Apply sticky note to the activity paper
- QR Code to public survey is on the activity if interested.
 Scan it with your phone.

Activity Three

Public Transportation Access Needs Identify Solutions

- Use sticky dots
- Identify top 3 services and activities you would prioritize



CONTACT US

General Comments or Questions: accessnorthtexas@nctcog.org

Gypsy Gavia
Program Manager
ggavia@nctcog.org

Evan Paret
Transportation Planner
eparet@nctcog.org
817-695-9145

Transportation Department Phone: 817-695-9240



THANK YOU

STAKEHOLDER MEETING ACTIVITY INSTRUCTIONS

Activity One

How Can Transit Be The Answer <u>Identify Challenges</u>

- Use a sticky note and marker to provide feedback
- Apply sticky note to the activity paper

Scan QR Code For Survey

Activity Two

Ask About Access North Texas Feedback to Improve Access

- Use a sticky note and marker to provide feedback
- Apply sticky note to the activity paper
- QR Code to public survey is on the activity if interested.
 Scan it with your phone.

Activity Three

Public Transportation Access Needs Identify Solutions

- Use sticky dots
- Identify top 3 services and activities you would prioritize

