

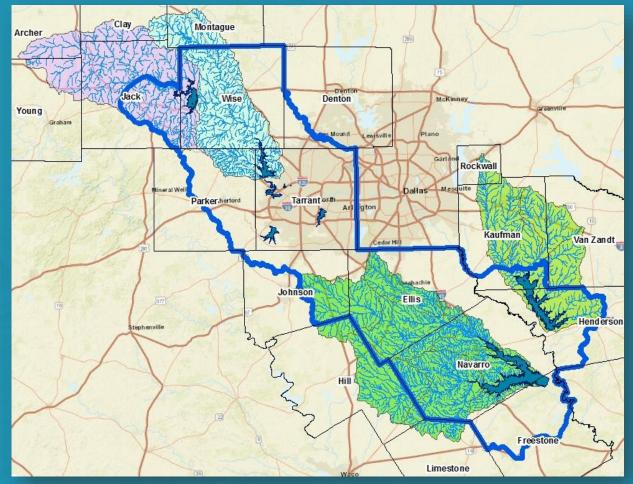
Richland-Chambers Watershed Protection Plan

TINA HENDON. SARAH GRELLA. MICHELLE WOOD-RAMIREZ.

TRWD Watersheds


4 Major Reservoirs
> 97,000 Surface Acres
> 760 Miles of Shoreline

Watersheds > 5,000 Square Miles > 5,500 Stream Miles



Watershed Protection Plans

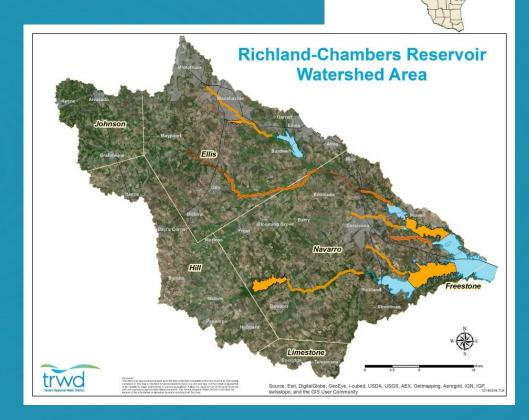
- A. Identify problem & sources
- B. Reductions needed to reach goals
- C. Identify measures needed to achieve reductions
- D. Assistance needed
- E. Education & outreach plan
- F. Schedule
- G. Milestones
- H. Criteria for measuring progress
- I. Monitoring Plan



Why We're Here

> TCEQ identified issues in streams & lakes

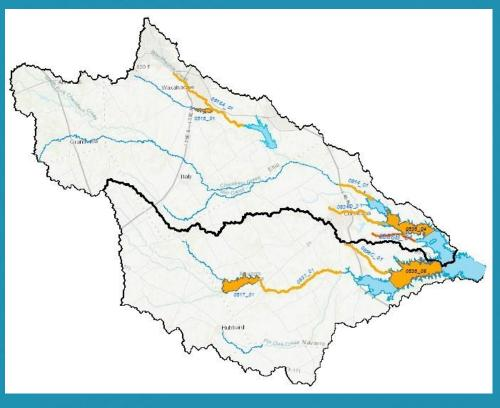
- > Nitrogen,
- > phosphorus,
- dissolved oxygen
- > Chlorophyl- α



Element A: Watershed Characterization and Pollutant Sources

What are the Issues?

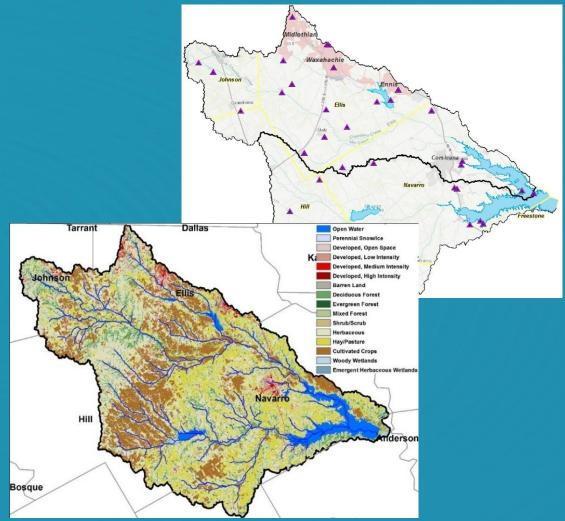
- Degraded quality of lakes and streams
 Nitrogen, phosphorus, dissolved oxygen, chlorophyll-α
- Drinking water capacity Sediment in lakes



Element A: Watershed Characterization and Pollutant Sources

What are the Causes?

- Point Sources
 WWTPs, sewer
 overflows
- Nonpoint Sources Erosion and rainfall runoff from rural lands, agricultural operations, urban runoff, channel erosion



Richland-Chambers WPP <u>Element B:</u> Goals and Pollutant Reductions

Goal Statement (Restoration)

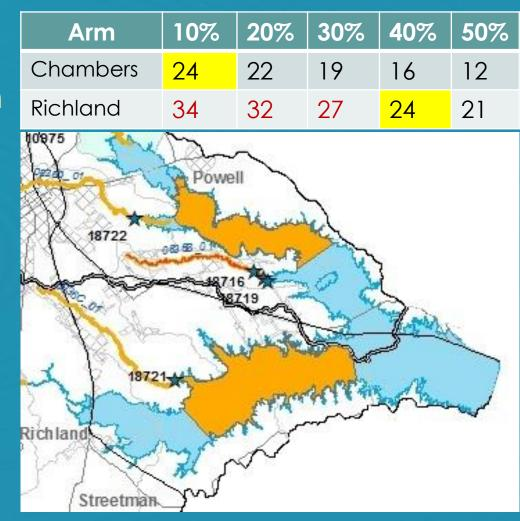
... streams and reservoirs in the Richland-Chambers reservoir meet appropriate water quality standards.

> Goal Statement (Protection)

... capacity of water supply reservoirs be protected by reducing erosion in the Richland-Chambers watershed.

Richland-Chambers WPP Element B: Goals and Pollutant Reductions

Richland-Chambers Lake
Total Phosphorus reduction
> 10% Chambers arm
> 40% Richland arm



Element B: Goals and Pollutant Reductions

Other Waterbodies

Richland and Chambers Creeks

Load Duration Curves to determine reductions

> Waxahachie Creek (inadequate data)

Trinity River Authority will resume sampling this site (site#?)

Cedar Creek, Post Oak Creek, Grape Creek, DO (inadequate data)

Intensive studies will be initiated by Trinity River Authority to confirm concerns and impairments. Richland-Chambers WPP <u>Element C: Management Measures</u>

> Urban & Developed Areas

- > Nutrient management
- Sediment trapping using green and conventional BMPs

> Agricultural & Rural Areas

State and Federal Conservation Plans and priority practices for farms and ranches

Stream Channel Erosion

Stabilization and restoration projects in priority areas.

> Targeted in priority areas



Richland-Chambers WPP Element C: Management Measures

Priority Ag & Rural Management Measures

Filter Strips Terraces, contour farming Residue management Crop rotation Prescribed grazing Brush management Nutrient Management

Cover crops Critical area planting Herbaceous weed control Range planting Riparian forest buffer Upland wildlife habitat management

Element D: Assistance Needed

Technical assistance from agencies, extension agents, private sector, landowners, and others for



> Planning, engineering, design, and education.

Financial assistance from agencies, nonprofit organizations, and corporations and industries to support planning and implementation of projects for

- natural resource conservation;
- wastewater and infrastructure design,
- construction, and management;
- riparian and channel management; and education.

Element E: Education & Outreach

- Stakeholder involvement and participation in plan
- Educational component associated with each management measure
- General natural resource & watershed/water quality awareness for the public

TOOLS

Demonstration sites Meetings and workshops Onsite technical assistance Citizen monitoring programs Training and certification programs Social media

Element F: Schedule

Element G: Interim Milestones

- Implementation over15 year timeframe
- Milestones planned & tracked in 3 year increments
- Annual report on implementation of management measures and other activities
- Review of WPP document every 5 years

Richland-Chambers WPP Element H: Criteria for Load Reductions

Assess progress toward water quality goals using TCEQ's biennial Integrated Report

Concerns <u>and</u> Impairments

Draft 2016 Texas Integrated Report for the Clean Water Act Sections 305(b) and 303(d)

This report includes information about the quality of Texas' surface waters as reported in 2016

The Texas Integrated Report describes the status of the state's waters, as required by Sections 305(b) and 303(d) of the federal Clean Water Act. It summarizes the condition of the state's surface waters, including concerns for public health, fitness for use by aquatic species and other wildlife, and specific pollutants and their possible sources.

The Commission adopted the Draft 2016 Texas 303(d) List on October 17, 2018.

Draft 2016 Texas Integrated Report

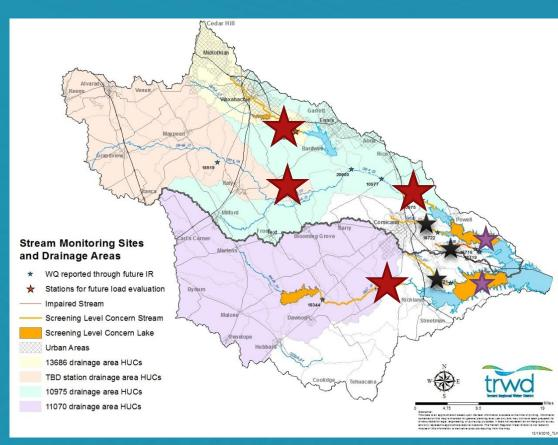
- Draft 2016 Texas 303(d) List 🔝
- Draft 2016 New Listings 🔝
- Draft 2016 De-listings 🔉
- Draft 2016 Water Bodies with Concerns for Use Attainment and Screening Levels 🔊
- Draft 2016 Texas Integrated Report Supplemental Data for Reservoir Nutrient Assessment 📓
- Draft 2016 Water Body Assessments by Basin
- Draft 2016 Index of Water Quality Impairments (Categories 4 and 5) 📓
- Draft 2016 Potential Sources of Pollution for Impairments and Concerns 🔉
- Draft 2016 Water Bodies Evaluated 🔊
- Draft 2016 Trophic Classification of Texas Reservoirs 🔉
- Draft 2016 Guidance for Assessing and Reporting Surface Water Quality in Texas 🔊

Element I: Monitoring

- Measure progress in water quality improvements
- > Waxahachie Creek
- Chambers Creek upper and lower
- Richland Creek



Confirm status of Post Oak, Grape, & Cedar Creeks



Update on TCEQ's 2016 Water Quality Report

Water Quality TCEQ Water Quality Reports

Period of Data Collected for TCEQ Integrated Report Cycles

Report	2005	'06	'07	'08	'09	'10	'11	'12	'13	'14	'16	'17	'18	'19
2014	Dec	>>	>>	>>	>>	>>	>>	Nov						
2016			Dec	>>	>>	>>	>>	>>	>>	Nov				
2018					Dec	>>	>>	>>	>>	>>	>>	Nov		

Water Quality

2014 Integrated Report: Dec 2005 - Nov 2012

Water Body	<u>N</u>	<u>P</u>	DO	<u>Chl-a</u>	<u>Chloride</u>
Chambers Creek Subwatershed					
Chambers Creek (lower)		С	С	С	Imp
Waxahachie Creek	С				
Lake Waxahachie				С	
Cedar Creek			Imp		
Post Oak Creek			С		
Richland Creek Subwatershed					
Richland Creek			С	С	
Navarro Mills Lake			С		
Grape Creek			С		
Richland-Chambers Lake				С	

TCEQ 305(b) Report; Imp = Impairment C = Concern

Water Quality


DRAFT 2016 Report: Dec 2007 - Nov 2014

Water Body (2016 report)	<u>N</u>	<u>P</u>	DO	<u>Chl-a</u>	<u>Algae</u>	<u>Sulfate</u>	<u>E. coli</u>
Chambers Creek Subwatershed							
Chambers Creek (lower)		С	Æ	С			С
Waxahachie Creek	С						
Lake Waxahachie				E			
Bardwell Reservoir					С	Imp	
Cedar Creek			Imp				
Post Oak Creek			С				С
Richland Creek Subwatershed							
Richland Creek			С	С			С
Navarro Mills Lake			С		С		
Grape Creek			С				
Richland-Chambers Lake				E	С		

Potential Sources of Bacteria

<u>Element A:</u> Pollutant Sources

- > Wastewater Plants
- Septic Systems
- Pets Dogs
- Livestock
 Cattle, horses, goats, sheep
- > Wildlife Deer
- > Non-natives Feral Hogs





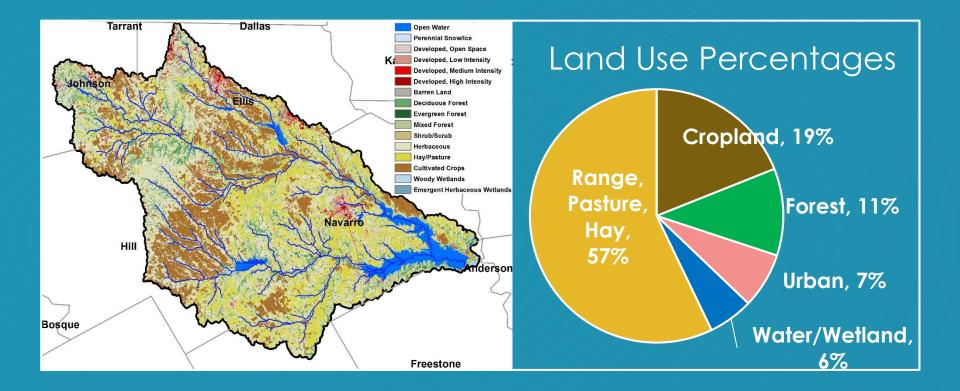
Analysis of Potential Sources SELECT Model

- Combines population, natural resource and land use data into mapping software.
- Estimates total <u>potential</u> loads from identified sources.
- Provides maps of <u>relative</u> bacteria loads across the watershed.
- > Used statewide in many watershed plans

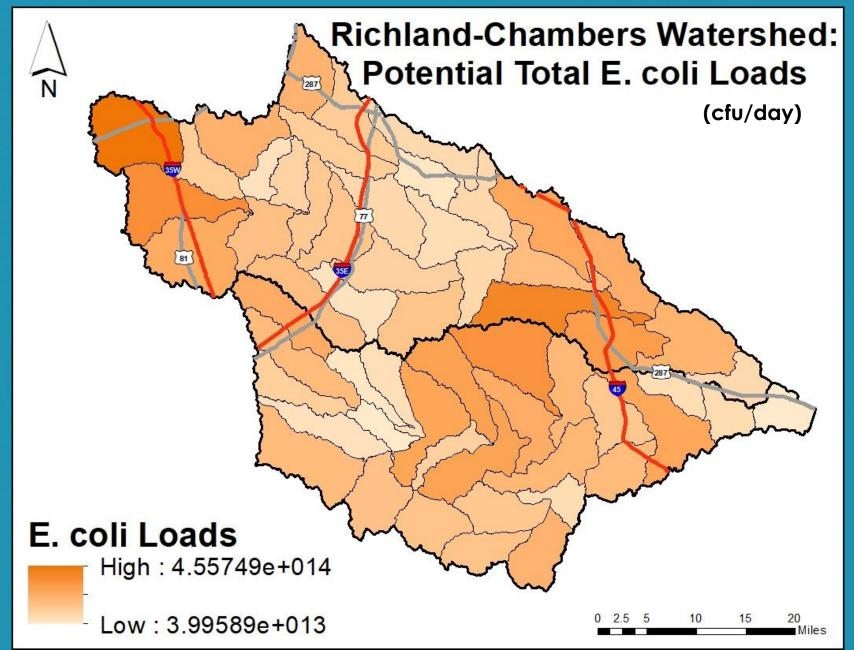
<u>S</u> patially <u>E</u> xplicit <u>L</u> oad <u>E</u> nrichment <u>C</u> alculation <u>I</u> ool

Does not provide exact loadings or locations

Analysis of Potential Sources Land Uses and Coverage



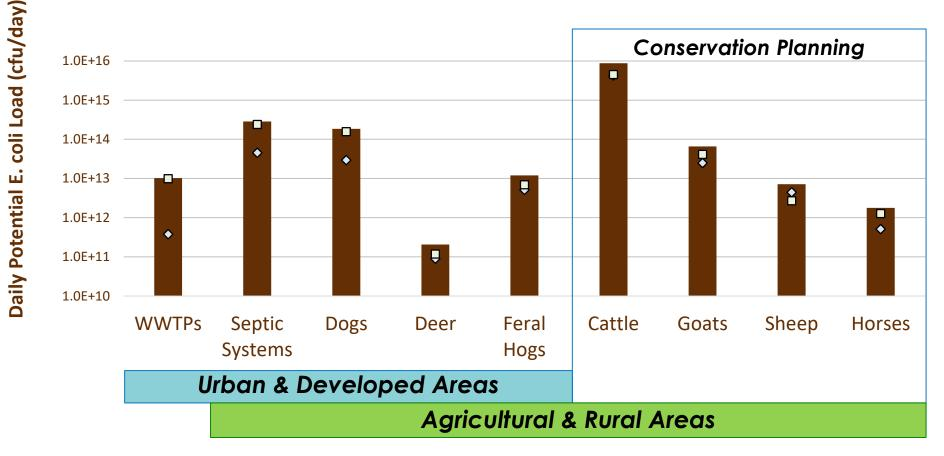
Analysis of Potential Sources



Relating Sources to Management

Total Potential Load from Identified Sources by Management Measure

■ RC Watershed Load ◇ Richland Subwatershed □ Chambers Subwatershed



Path Forward

- Incorporate TCEQ 2016 Report into the WPP through maps, tables, and text
 - Pollutants added and removed
 - Investigate/confirm additions
 - Research potential sources of sulfate in Lake Bardwell
- > Add bacteria-related sources, management measures, and education programs
- > Add bacteria-related technical/financial assistance opportunities

Questions?

MULTIST



GRILIFE



ROWLETT CREEK WATERSHED CHARACTERIZATION 319 Grant

- Purpose is to develop a watershed protection plan to improve water quality in Rowlett Creek Watershed.
- Proactively applied for the grant with SMU and TAMU AgriLife.
- While the characterization and modeling is being conducted, a 2nd grant will be applied for.
- The 2nd grant will be used to develop a Watershed Protection Plan for Rowlett Creek Watershed as a whole.
- Once submitted to the TCEQ and hopefully approved, the WPP allows any entity within Rowlett Creek Watershed to apply for funding for green infrastructure.
- For more information visit: <u>https://www.tceq.texas.gov/waterquality/nonpoint-source/grants</u>

ROWLETT CREEK WATERSHED CHARACTERIZATION 319 Grant

- Texas A&M AgriLife Extension: Dr. Fouad Jaber
 - Works with project partners to collect water quality data to characterize the Rowlett Creek Watershed with regard to bacteria and nutrient impairment.
 - Data will also be used to model the watershed to determine best management practices that will restore the creek.
 - A stakeholder group will be developed and invited to attend meetings with plans to develop a Watershed Based Plan in subsequent years.
- Southern Methodist University: Dr. Wenjie Sun
 - Oversee the entire design, implementation and administration of the project with focus on the sample collection and water quality analysis with regard to bacterial and nutrient impairment.
- City of Plano provides support to AgriLife and SMU by the following actions:
 - Assistance with sample collection and water quality analysis
 - Establishment of a watershed group and facilitation of stakeholders
 - Development of outreach and educational materials





ROWLET CHARACTE

- Texas A&M
 - Works charact and nu
 - Data w manag
 - A stake meetine subsed
- Southern I
 - Overse
- the pro analysi City of Plai the followir
 - Assista
 - Establis
 - Develo



FE

sis kahaldare

LYLE SCHOOL OF ENGINEERING

- Town of Allen -Cottonwood Creek eadwater Rowlett Creek Pittman Creek -Spring Creek Brown Branch Rowlett Creek Rowlett Creek -Lake Ray Hubbard
- 5 sites at confluence points
- ISCO units will be installed
- Routine and Stormwater Sampling
- Routine: Grab Samples Quarterly
- Stormwater: at least 9 storms a year for 2 years

TEXAS STREAM TEAM

at The Meadows Center for Water and the Environment

Dedicated to understanding and protecting the 191,000 miles of Texas waterways.

THE MEADOWS CENTER FOR WATER AND THE ENVIRONMENT

TEXAS STREAM TEAM



MISSION:


To facilitate environmental stewardship by empowering a statewide network of concerned citizen scientists, partners, and institutions in a collaborative effort to promote a healthy and safe environment though environmental education, data collection, and community action.

WHAT WE DO

Environmental

Education

- Data Collection
- Data Use
- Community Action
- Watershed Services





CERTIFICATION TRAINING COURSES

- Standard Core Water Quality Monitoring
- Paddler Core Water Quality Monitoring
- Advanced NPS Water Quality Monitoring
- E. coli Monitoring and Analysis
- Riparian Bull's Eye Evaluation NEW
- Macroinvertebrate Rapid Bioassessment NEW




DATA COLLECTION AND PARAMETERS

Core Water Quality Parameters

- Temperature
- pH
- Dissolved Oxygen
- Specific Conductivity
- Total Dissolved Solids
- Salinity
- Secchi Disk and Total Depth
- Field Observations

Advanced Water Quality Parameters

- E. coli
- Nitrate-Nitrogen
- Orthophosphate
- Turbidity
- Streamflow



DATA USE

- Inform communities about local water quality
- Municipalities outreach messages
- Data Summary Reports
- Submitted to EPA's water quality database
- WPP and TMDLs
- TST Partners
- Interpretive displays, education and outreach event
- Research projects
- Presented on Waterways <u>Dataviewer</u>



WATERWAYS DATAVIEWER DATA ENTRY SYSTEM

Action	Site ID	Sample Date	Air Temperature (° C)	Water Temperature (° C)
Edit Del	<u>81349</u>	7/17/2018	32.10	27.70
Edit Del	81229	7/16/2018	34.00	27.00
Edit Del	80336	7/16/2018	32.00	24.00
Edit Del	<u>81074</u>	7/15/2018	27.00	27.10
Edit Del	80347	7/15/2018	32.00	31.20
Edit Del	10743	7/14/2018	30.00	28.00
Edit Del	10749	7/14/2018	28.00	27.00


Upon submission and verification, data is uploaded directly to the TST Database.




RIPARIAN EVALUATION & MACROINVERTEBRATE BIOASSESSMENT PROGRAM

> Assess the health of waterways based on the riparian habitat and the aquatic insects that are present there.

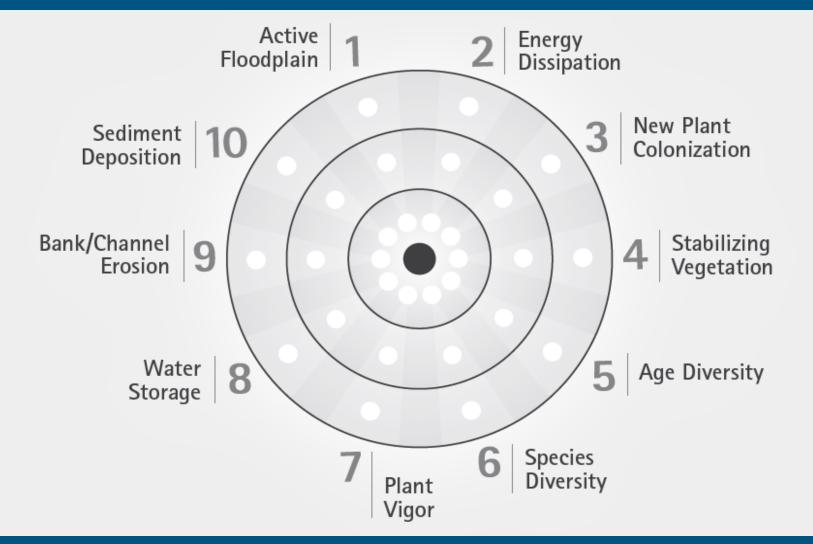
YOUR REMARKABLE RIPARIAN





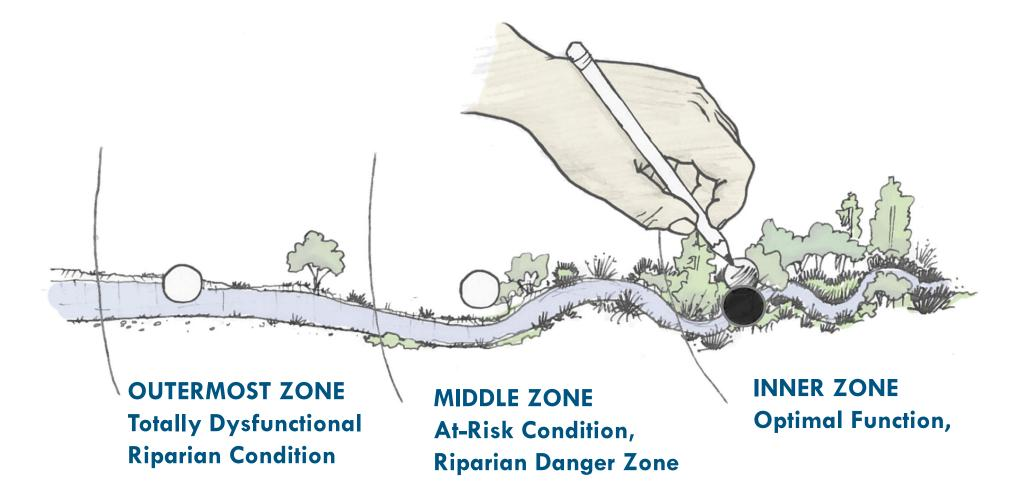
- Field Guide to riparian plants found within most of Texas
- Cultivates awareness and appreciation for riparian plants and the role they play in the production of abundant, clean water
- Used as a companion to complete and submit forms with one to four photos to report observations to Texas Stream Team

RIPARIAN BULL'S-EYE EVALUATION TOOL



Ten riparian indicators to guide your eye in assessing riparian landscapes for their function and identifying activities that may be hindering the natural riparian recovery process

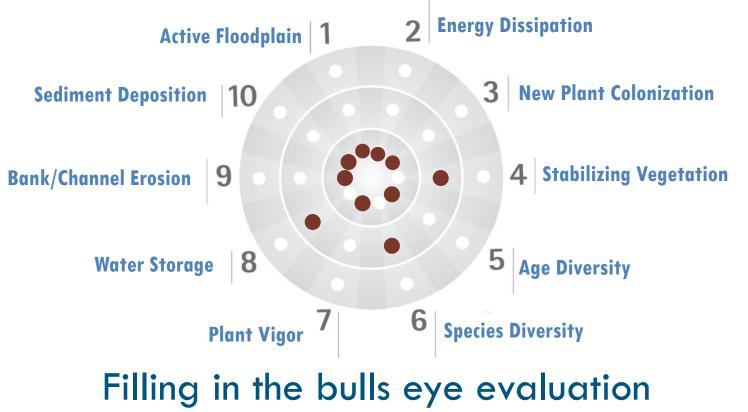
THE BULL'S-EYE ZONES



PUTTING IT <u>ALL</u> TOGETHER OBSERVATION IS A POWERFUL TOOL







REQUEST A RIPARIAN EVALUATION TRAINING EVENT







MACROINVERTEBRATE RAPID BIOASSESSMENT TRAINING





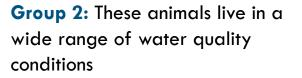
MACROINVERTEBRATE RAPID BIOASSESSMENT

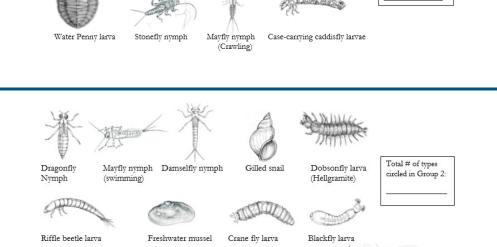
Alderfly larva

Net-spinning caddisfly

Larva

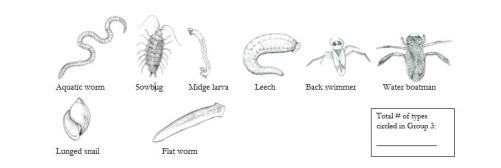
Group 1: These animals are mostly intolerant to pollution. Their dominance generally signifies Good to Excellent water quality





Total # of types circled in Group 1:


Group 3: These animals are mostly tolerant of pollution. Their dominance generally signifies poor water quality.



Freshwater clam

Crayfish

Scud



MACROINVERTEBRATE IDENTIFICATION RESOURCES

For identifying aquatic macroinvertebrates and group according to pollution tolerance and water quality conditions refer to:

- General Key for Macroinvertebrates
- A Guide to Freshwater Ecology
- Key to Macroinvertebrate Life in the River

Thank you! 512-245-1346 txstreamteam@txstate.edu



THE MEADOWS CENTER FOR WATER AND THE ENVIRONMENT

TEXAS STREAM TEAM